## **Review** Article

# Lake Sediment Studies in Ice-Free Regions of East Antarctica – An Indian Perspective

## ANISH KUMAR WARRIER<sup>1,#,\*</sup>, B S MAHESH<sup>1</sup> and RAHUL MOHAN<sup>1</sup>

<sup>1</sup>National Centre for Antarctic and Ocean Research, Earth System Science Organisation, Headland Sada, Vasco-da-Gama, Goa 403 804, India <sup>#</sup>Present address: Department of Civil Engineering, Manipal Institute of Technology, Manipal University,

Manipal 576 104, Karnataka, India

(Received on 13 May 2016; Accepted on 25 November 2016)

Antarctica plays a vital role in controlling Earth's climate. Recent data indicates that there are widespread changes in Antarctica, especially the Antarctic Peninsula due to global warming. Therefore collecting past climatic information from ice-cores, marine and lake sediments are extremely important as the data can be utilized in the available models to plausibly model the future climate for the region. Lake sediments are widely found in Schirmacher Oasis, Larsemann Hills and Vestfold Hills in East Antarctica. During the period 2010-2015, considerable amount of work has been done on surficial sediments, water samples from the sediment-water interface and sediment cores from lakes of these regions for different environmental applications, such as provenance, bacterial diversity and paleoclimatic studies. Techniques such as environmental magnetism, geochemistry (organic and inorganic), sedimentology, clay mineralogy, scanning electron microscopy and geochronology have been employed on these sediments to decipher the past climate and environmental changes on different time-scales and to understand the provenance of these sediments. Few paleoclimatic studies are limited to the Holocene whereas a couple of studies document glacial-interglacial climatic variations in Schirmacher Oasis. These studies have a much better chronological framework when compared to the earlier studies. However, there are still issues with the temporal resolution of the data when compared with ice-cores which offers much better sample resolution. It is therefore crucial that future studies on lake sediments from these regions be made on a high-resolution interval which will allow the researchers to have a good correlation with other archives such as ice-cores, etc.

## Keywords: Lake Sediments; Ice-free Regions; Paleoclimate; Schirmacher Oasis; Larsemann Hills; Vestfold Hills; East Antarctica

### Introduction

The continent of Antarctica plays a crucial role in controlling the Earth's climatic system. Hence, it is equally important to study how climate has evolved in Antarctica during the geological past. The past climatic data can be used to predict the climatic patterns in the future. Recent studies have shown that the western part of Antarctica has warmed up considerably during the last 50 years, especially the Antarctic Peninsula, when compared with its eastern counterpart (Steig *et al.*, 2009; Vaughan *et al.*, 2003). In order to place observed and predicted 21<sup>st</sup> century climate change in perspective, reliable and highly

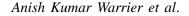
resolved paleoclimatic data from Antarctica is essential (Kaplan and Wolfe, 2006). Unlike the *tropical* and *temperate* regions, past climate reconstruction in Antarctica is restricted to ice-cores, marine and lake sediments.

It is well established that lakes are "*sentinels* of change". They are sensitive and respond rapidly to changes in climate, integrating information about these changes in their sediments. Lakes, which record a host of paleoenvironmental conditions in their sediments not only serve as archives for their past-history but also record past environmental conditions of its surrounding region (Smeltzer and Swain, 1985)

<sup>\*</sup>Author for Correspondence: E-mail: akwarrier@gmail.com

and mechanisms of climate change. Lakes respond well to changes in environmental conditions such as seasonal temperature shifts, period of ice-free conditions, catchment runoff and input of glacial meltwater. These responses are reflected in the variation of sediment composition and associated proxy variables. The continent of Antarctica is bestowed with several ice-free regions namely, Larsemann Hills, Schirmacher Oasis, Bunger Hills, Vestfold Hills, etc. There are more than 100 lakes in Schirmacher Oasis and 150 lakes in Larsemann Hills which are classified into epishelf, pro-glacial and land-locked depending on their geomorphic characteristics (Ravindra, 2001). Similarly, Vestfold Hills contains more than 300 lakes which are either fresh or brackish depending on its proximity to the marine shoreline (Swadling et al., 2001) According to Smol and Cumming (2000), the climatic information recorded in the sediments of these polar lakes offers tremendous potential in reconstructing the past climate and environmental changes.

India's early attempt on freshwater lakes in East Antarctica was in the austral summer of 1984-85 to describe the microfaunal component of freshwater habitats in Schirmacher Oasis (Ingole and Parulekar, 1993). Since then quite a few studies have been made on lake sediments from Schirmacher Oasis (Sharma et al., 2007; Sharma et al., 2000; Sinha et al., 2000a; Sinha and Chatterjee, 2000) to decipher the past climate, long-distance transport of palynodebris and pollen (Bera, 2004; Sharma et al., 2002) and presence of freshwater protozoans - Arcellaceans (Mathur et al., 2006); Water samples from the lakes of Schirmacher Oasis have been utilized too for hydrogen and oxygen isotopic studies (Sinha et al., 2000b); and quartz grains from surficial sediments of lakes in Larsemann Hills (Narayana et al., 2010) and Schirmacher Oasis (Asthana and Chaturvedi, 1998) have also been studied to understand their provenance. In this paper, we have provided a review of work carried out in the three ice-free regions of East Antarctica (Fig. 1), namely Schirmacher Oasis, Larsemann Hills and Vestfold Hills since 2010-2011. The review is broadly based on work carried out on surficial sediments and sediment cores from the three regions.



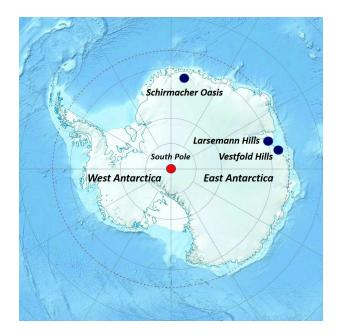


Fig. 1: General map of Antarctica showing the locations of Schirmacher Oasis, Larsemann Hills and Vestfold Hills

## Studies on Surface Sediments and Sediment-Water Interface From Lakes

Table 1 provides a brief indication of the type of studies carried out on lake-bed sediments and water samples from sediment-water interface from lakes of Schirmacher Oasis and Larsemann Hills over the past few years. The techniques that have been employed on the surface sediments are sedimentology, geochemistry, scanning electron microscopic observations and clay mineralogy to understand the provenance of these sediments as well as the geological processes.

Srivastava *et al.* (2011) studied the clay mineralogical properties of glacial sediments found near the lakes of Schirmacher Oasis. The main aim of the study was to understand the origin of clay minerals in the sediments and decipher the paleoclimate. The clay content was separated from the sediment and studied for mineral identification using differential thermal analysis, thermogravimetric analysis and X-ray diffraction analysis. The results showed well-developed peaks of chlorite, illite, kaolinite, smectite and vermiculite. Most of the aforementioned clay minerals were formed due to weathering and alteration of igneous and metamorphic rocks of Schirmacher Oasis under cold climatic

Sl.No.	Location	Studies made	Reference
1.	Schirmacher Oasis	Sedimentology, Mineralogy and Scanning Electron Microscopic observations of Quartz grains	Shrivastava et al. (2012)
2.	Schirmacher Oasis	Differential thermal analysis, Thermogravimetric analysis and X-ray diffraction analysis	Srivastava et al. (2011)
3.	Schirmacher Oasis	Geochemistry and Mineralogy	Srivastava et al. (2013)
4.	Schirmacher Oasis	Sedimentology	Srivastava at al. (2012)
5.	Schirmacher Oasis and Larsemann Hills	Sedimentology	Asthana et al. (2013)

Table 1. Details of studies made on surficial sediments from lakes of Schirmacher Oasis and Larsemann Hills

conditions. Chlorite was formed due to the physical weathering of igneous and metamorphic rocks, whereas kaolinite - a product of chemical weathering of feldspar, was formed during relatively warmer climatic conditions. Smectite was interpreted to be of authigenic origin formed due to transformation of pyroxene, basalt and dolerite, whereas vermiculite was derived from the primary micas. The study provides good baseline data of clay minerals from the sediments of Schirmacher Oasis and can be ably used in studying the past climate.

In another study on surficial sediments, Shrivastava et al. (2012) investigated the sedimentological and mineralogical properties of surficial sediments from two epi-shelf lakes in Schirmacher Oasis. In addition, scanning electron microscopy observations were made on quartz grains from these sediments to evaluate the sedimentary provenance, modes of transport and weathering features. The study revealed that the quartz grains underwent different modes of physical weathering and chemical precipitation before they were deposited in these epi-shelf lakes as sediments. The sediments were mainly gneissic in composition as revealed by chemical analysis and saltation and suspension were believed to be the two dominant modes of transportation of the poorly sorted glaciofluvial sediments.

Srivastava et al. (2012) made a detailed sedimentological investigation on sediment samples from different regions (polar ice, ice-free lakes, lakes and the coastal shelf area) in the Schirmacher Oasis. Basic stati-stical particle-size parameters like graphic mean, standard deviation, skewness and kurtosis were calculated for samples from the four locations. The results indicated that the Schirmacher Oasis is mainly characterized by glacial processes, including deposition and erosion of the sediments by glaciers, melt-water channels and winds, thus influencing the sediments in various ways. All the sediment samples were all poorly to very poorly sorted, fine-skewed to nearsymmetrical and platykurtic to leptokurtic in nature.

Srivastava et al. (2013) also performed mineralogical and geochemical studies on glacial sediments collected from different locations in Schirmacher Oasis. Mineralogically, the sediments are predominantly made up of quartz and feldspar in higher proportion, and a large variety of heavy minerals: zircon, tourmaline, rutile, garnet, hornblende, hypersthene, enstatite, kyanite, sillimanite, andalusite, zoisite, lawsonite, chlorite, spinel, topaz, and opaques. The rare earth and trace elemental data relative enrichment in the coarse fraction as against fine fraction, indicating enrichment of heavy minerals in the coarse fraction. The sediments were mainly transported by melt-water streams and wind. However, transport under the influence of gravity and glacier action was also evident. The sediments underwent low degrees of chemical weathering (incipient to moderate) and the overall conclusion made through this study was that although there were minor differences amongst the sediments collected from different locations, they represented similar geochemical and mineralogical characteristics.

Asthana *et al.* (2013) studied the sedimentological properties of surface sediments from Schirmacher Oasis and Bharati Promontory, Larsemann Hills with an aim to understand the sedimentary and glacial processes taking place in the two regions. In addition to sedimentological data,

scanning electron microscopic (SEM) observations on quartz grains were also made to strengthen the data. Field observations, sedimentological data and SEM of quartz grains from both the regions showed similar results. However, the extent and strength of glacial and glaciofluvial processes varied between the two regions. The field observations and SEM studies indicated that the effect of glaciers were quite prominent on quartz grains from Larsemann Hills, whereas, glaciofluvial activity played a dominant role in leaving its imprints on quartz grains from Schirmacher Oasis. The sedimentological data suggested that the sediments in both areas were poorly sorted and made up of pebble, sand, silt and minor clay fractions. Higher content of % sand was reported from both the regions. The silt + clay weight percentage was much less than that of sand in both the areas, which could have been removed by localized melting and fluvial action. A change in energy

conditions was evident from the bimodal and polymodal distribution of sediments from both the study areas. The authors concluded that the periglacial environment of Schirmacher Oasis and Bharati Promontory, Larsemann Hills are characterized by a wide range of sedimentary and glacial processes, resulting in different combinations of erosional and depositional features.

In another study, Huang et al. (2013; 2010) characterised the bacterial diversity of water samples close to the sediment-water interface from Lake Tawani and Lake Untersee in Schirmacher Oasis. The objective of the study was to investigate the variety of bacteria present in the lakes of Schirmacher Oasis, especially those connected through surface channels and encompassed by valleys. The study would help in unraveling the dynamic nature of these unique seasonal, freshwater lakes, which potentially harbors highly adapted bacterial taxa with defined ecological functions. To this effect, the authors used cultureindependent Bacterial Tag Encoded FLX Amplicon Pyrosequencing (bTEFAP), clone library construction, and culture-based analysis to target the eubacterial 16S rRNA gene. The results show the presence of around thirteen bacterial phyla and one-hundred and twelve genera. Bioinformatics analysis on the bTEFAP exhibited higher coverage of the bacterial composition in the waters of the Lake. When compared to other available methods, this method was able to detect different members of the phyla: Chloroflexi,

*Gemmatimonadetes, Planctomycetes, Nitrospira,* and *Candidate Division TM7* due to the method's higher sensitivity. The authors finally propose the use of multiple approaches to identify more complete bacterial community rather than relying on any single technique.

## Paleoclimate Reconstruction Using Lake Sediments and Paleo-Lake Deposits

Since 2010-2011, a number of studies have been made on lake sediments and paleo-lake deposits from Schirmacher Oasis, Larsemann Hills and Vestfold Hills to decipher the paleoclimate/paleoenvironment. A variety of techniques have been used for this purpose. For example, environmental magnetism, sedimentology, geochemistry, biogenic silica, diatoms etc. Table 2 provides details of paleoclimate studies (using various proxies) that have been carried out on sediment cores and paleo-lake deposits from the three regions.

Phartiyal et al. (2011) reconstructed the evolution history of Schirmacher Oasis from 13 cal ka B.P. to the Present by analyzing the magnetic susceptibility (MS) and loss-on-ignition (LOI) data for seven sediment profiles from five paleo-lake deposits. The LOI data suggested a very low organic content, whereas MS data helped in the reconstruction of changing detrital input. The presence of longer sediment profile (> 1 m thick) indicated the presence of five large lakes in the Schirmacher Oasis during the Holocene, which shrunk over a period of time leading to the occurrence of smaller lakes. The authors inferred that from 13 to 12.5 cal ka B.P., the whole of Schirmacher Oasis was dominated by glaciers with the present day land-locked lakes being the glacial lakes. The onset of Holocene warming at 11.5 cal ka B.P. led to the retreating of glaciers giving rise to five large proglacial lakes which occupied the low-lying valleys of Schirmacher Oasis. The drying of the landlocked lakes was attributed to several factors such as lack of water supply during summer months due to the recession of glaciers, reduced precipitation or snow accumulation, less melt-water streams, strong winds and sublimation of the lake due to prolonged ice-cover. On the other hand, the proglacial and the epishelf lakes continue to have a regular source of melt water from the continental ice sheet and the ice shelf, respectively. The authors inferred that although the clear cause of

Sl.No	o. Area of Study	Name of the Lake	Techniques used	Time-span	Reference
1.	Schirmacher Oasis	Paleo-lake deposits	Magnetic susceptibility, loss-on-ignition and geochronology	13 cal ka B.P. to the Present	Phartiyal et al., 2011
2.		Paleo-lake deposits	Environmental magnetism, geochemistry and geochronology	13 cal ka B.P. to the Present	Phartiyal, 2014
3.		Sandy Lake	Environmental magnetism, geochrono- logy, sedimentology and scanning electron microscopy of quartz grains	42.5 to 1.16 cal ka B.P.	Warrier <i>et al.</i> , 2014; Warrier <i>et al.</i> , 2016
4.		Long Lake (L-27)	Organic geochemistry, sedimentology and geochronology	48 cal ka B.P. to the Present	Mahesh et al., 2015
5.		Lake L-6	Plant fossil	10.65 cal ka B.P.	Singh et al., 2012
6.	Larsemann Hills	Lake L-2	Sedimentology, biogenic silica, total organic carbon and geochronology	8.3 cal ka B.P. to the Present	Govil <i>et al.</i> , 2011; Govil <i>et al.</i> , 2012
7	Vestfold Hills	CD-01 Lat: 68°37' 26.7"S; Long: 77°58'14.6"E	Diatoms and geochronology	6.5 to 2.5 cal ka B.P	Mazumder <i>et al.</i> 2013a; Mazumder <i>et al.</i> 2013b; Mazumder and Govil, 2013

 Table 2. Details of paleoclimate studies made on sediment cores from lakes of Schirmacher Oasis, Larsemann Hills and Vestfold Hills

the lowering of water levels for these palaeolakes was not known, they could still serve as an important source of information for Quaternary researchers.

There are very few studies from Schirmacher Oasis wherein lake sediments have shown the potential of recording climatic variations on glacial-interglacial timescales. By analyzing the environmental magnetic and geochemical properties of sedimentary deposits of Schirmacher Oasis, Phartiyal (2014) reconstructed the climatic conditions during the past 13 cal ka B.P. Higher values of magnetic concentration-dependent parameters correspond to colder periods and low values reflect comparatively warmer lacustrine phases. Multivariate cluster analysis of the paleoclimatic data enabled the author to trace six phases of climatic fluctuations between 13 and 3 cal ka B.P. According to the author, Schirmacher Oasis experienced a short phase of relatively warmer climatic conditions during 12.5 cal ka B.P. (Late Pleistocene), 11-8.7 cal ka B.P. (Early Holocene Optimum) and 4.4-3 cal ka B.P. (Mid-Holocene Hypsithermal). This observation was made due to the decreased values of magnetic concentrationdependent parameters. Several major elements (Fe, Rb, Zn, Mo, Co, Pb, Mn, Cu and As) were observed in the sediments in order of decreasing abundance.

Based on the environmental magnetic properties

of sediments deposited in Sandy Lake, glacialinterglacial climatic variation was reconstructed for the past 42.5 cal. ka B.P. (Fig. 2; Warrier et al., 2014). The magnetic minerals present in the sediments were not affected by the presence of authigenic greigite, bacterial and anthropogenic magnetite. The magnetic mineralogy was dominated by the presence of titanomagnetite as evident by scanning electron microscopic observations. Glacial periods were characterized by high magnetic mineral concentrations (high values of  $\chi_{\text{lf}}$  and SIRM) and coarse SSD titanomagnetite (low  $\chi_{\text{ARM}}/\text{SIRM}, \chi_{\text{ARM}}/\chi_{\text{lf}}$  and high S-ratio values). Extremely cold periods in the Schirmacher Oasis were recorded during 40.78, 36.08, 34.51, 29.03 and, 28.02-21.45 cal. ka B.P. Relatively warm periods were documented during 38.44–39.22 cal. ka B.P., 33.73–29.81 cal. ka B.P. and 28.52 cal. ka B.P. The LGM has documented the highest concentration of magnetic minerals, indicating widespread glaciation in the Schirmacher Oasis. The Holocene period was characterized by alternating phases of relatively warm (12.55-9.88 cal. ka B.P. and 4.21-~2 cal. ka B.P.) and cold (9.21-4.21 cal. ka B.P. and from ~2 cal. ka B.P. onwards) events. Many of the relatively warm and cold events discerned in this study were correlatable with other lake sediment and ice-core records from the Schirmacher Oasis and other ice-free areas in East Antarctica. This study

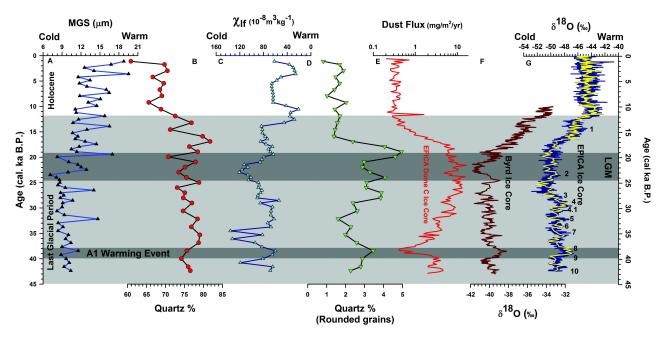


Fig. 2: Comparison of (A) mean grain size, (B) % quartz, (C) magnetic susceptibility (÷<sub>IF</sub>), (D) % rounded quartz grains data of Sandy Lake sediments in Schirmacher Oasis (modified after Warrier *et al.*, 2014, 2016) with (E) dust flux (Lambert *et al.*, 2012) and oxygen isotopic data of ice-cores from (F) Byrd (Blunier and Brook, 2001) and (G) EDML (EPICA Community Members, 2006) station in the Dronning Maud Land, East Antarctica. A1 is one of the seven warming events reported in Antarctica during the past 90 cal. ka B.P. (Blunier and Brook, 2001)

provided environmental magnetic evidence for the Schirmacher Oasis escaping full glaciation during the past 40,000 years. This was the first report of a detailed environmental magnetic record of glacial– interglacial climatic variations from the Schirmacher Oasis.

Sediment particle size and quartz grains deposited in the sediments of Sandy Lake were used to understand their provenance and also the strength of the transporting medium during the past 42.5 cal ka B.P. (Warrier et al., 2016). The poorly sorted and finely skewed sediments showed different modes of grain size distribution throughout the last 43 cal ka B.P. The statistical parameters of grain size data (sorting, skewness, kurtosis, mean grain size,  $D_{10}$ ,  $D_{50}$ , D<sub>90</sub> and SPAN index) indicated that the sediments were primarily transported by melt-water streams and glaciers. During the last glacial period, wind activity was strong as evident by the good correlation between rounded quartz data and dust flux data from EPICA ice-core data. The mean grain size values were low during the last glacial period indicating colder climatic conditions and the values increased after the last glacial maximum (LGM) which suggested an increase in the

energy of the transporting medium, i.e., melt-water streams. Scanning electron microscopic (SEM) studies of selected quartz grains and analyses of various surface textures indicated that glacigenic conditions must have prevailed at the time of their transport. Semi-quantitative analyses of mineral (quartz, feldspar, mica, garnet and rock fragments & other minerals) counts suggested a mixed population of minerals with quartz being the dominant mineral. Higher concentration of quartz grains over other minerals indicated that the sediments were compositionally mature. The study revealed the different types of physical weathering, erosive signatures, and chemical precipitation most of them characteristic of glacial environment which affected these quartz grains before final deposition as lake sediments.

Organic geochemical and sedimentological data from sediments deposited in Long Lake (L-27), Schirmacher Oasis, provide a history of glacialinterglacial climatic variations during the last 48 cal ka B.P. (Mahesh *et al.*, 2015). The multi-proxy record ( $C_{org}$ ,  $\delta^{13}C$ , C/N) gives evidence that the organic carbon analyzed from the lake is predominantly allochthonous. The lowest values of organic carbon during the last glacial and major part of Holocene indicated that the productivity was generally lower suggesting longer ice-cover period due to extreme cold conditions. The sustained Holocene warm conditions would have resulted in the lake experiencing longer ice-free conditions beginning at 6 cal ka B.P. as evident in the grain size variation. The particle size variation in the lake system is primarily governed by a combination of input through ice-melt water and aeolian action. The higher sand content during the Holocene than the glacial period indicates the warming conditions. The results show that Long Lake's response to Antarctic climate is reflected in its response to the ice-cover conditions which regulates the productivity and sedimentation in the lake system.

Singh et al. (2012) reported the presence of Pohlia nutans - moss species in a sediment core from Lake L6 in Schirmacher Oasis. The authors reported a radiocarbon date of 10.65 cal ka B.P. for the sediment layer (160-162 cm) from where the moss species was obtained. The preserved Holocene subfossil moss included delicate leaves, axes and rhizoids and perfectly matched the extant specimen of P. nutans. This was the first record of this sub-fossil from the central Dronning Maud Land (cDML), although the species is one of the most commonly found as part of the present-day flora in other parts of Antarctica. The current moss distribution data will be useful in monitoring the changes in its population and diversity in the Schirmacher Oasis region and also be helpful in reconstructing the past climate and environmental changes.

Govil *et al.* (2011) reconstructed the Holocene paleoenvironmental conditions by analysing the biogenic silica, sand and organic carbon concentrations in a sediment core from Lake L2 situated in the Grovnes, Larsemann Hills. The 78 cm sediment core represented a time-span of ~8.3 cal ka BP. The sediment core showed higher productivity values from ~8.3 to ~6 cal. ka B.P. High % sand suggested that sediments were deposited due to glacio-fluvial activity during ~8.3 to ~5 cal. ka B.P. Total organic carbon showed little variation throughout the sediment core, except in the upper ~10 cm (~4 cal. ka B.P.) part wherein it is comparatively high. The increased TOC in the upper part of the core possibly indicated the presence of algal mats due to exposure of the lake to the ice-free conditions. The BSi showed positive correlation with sand content during ~8.3 to ~5 cal ka BP and negative correlation from ~ 5 cal ka B.P. to the Present which was attributed to the high and low ratio of Al:SiO<sub>2</sub> (Govil *et al.*, 2012).

Detailed study on diatom assemblage was carried out on sediments from an inland lake situated in Vestfold Hills, East Antarctica. AMS 14C dates of the sediments of the lake extrapolate the time span of ~6500 to 2500 years BP. A total of thirteen diatom species were identified up to species level from the 47 cm length of the core. Eleven pennate forms (namely, Achnanthes aff. Achnanthes groenlandica, A. taylorensis, Amphora ovalis, Cocconeis costata, Diploneis crabro, D. smithii, Fragilariopsis curta, F. ritscheri, Navicula directa, Navicula sp. A and Trachyneis aspera) and two centric forms (namely, Paralia sulcata and Thalassiosira anguste-lineata) were identified. The variation of total diatom population and the abundance of salt crystal present in sediments suggest that the constant seawater influence (which was predominated in early Holocene) got weakened after ~5000 yrs BP till date (Mazumder et al. 2013a). Based on the abundance of icier condition indicator species Fragilariopsis curta along with other diatom assemblages (using unweighted pair group averaging method of Q-mode Cluster Analysis), it also can be concluded that Late Holocene experienced relative warmer climatic condition than its previous period (Mazumder et al. 2013b; Mazumder and Govil, 2013).

### **Scope for Future Work**

A number of studies have been made on surface sediments and sediment cores from the three regions in East Antarctica. It can be seen that paleoclimate data obtained from sediment cores are quite little and also have a coarser temporal resolution with only a couple of studies extending back to glacial-interglacial timescale (~ 42.5 and ~ 48 cal ka B.P.; Warrier et al., 2014, 2016; Mahesh et al., 2015). It is therefore necessary that future studies on lake sediments from Schirmacher Oasis, Larsemann Hills and Vestfold Hills be carried out with a clear aim of obtaining the longest possible sediment cores from the different types of lakes i.e., epishelf, pro-glacial and land-locked lakes. Closer interval sampling must be carried out to obtain high-resolution paleoclimate/paleoenvironment data. The high-resolution data will allow the researchers to have a good correlation with other archives such as ice-cores etc. Apart from closer interval sampling, newer proxies such as biomarkers, fossil pigments, glycerol dialkyl glycerol tetraether (GDGT) lipids etc. may also be used for getting quantitative estimates of past temperature variations.

## Acknowledgements

We are grateful to the Secretary, Ministry of Earth

Sciences and Director, ESSO-NCAOR for their constant encouragement and support under the project Past Climate and Oceanic Variability. We thank Dr. Shailesh Nayak, Distinguished Scientist, Ministry of Earth Sciences for encouraging us to write this review article. We thank Dr. Abhijit Mazumder and Dr. Pawan Govil, BSIP, for providing inputs about their work done in Larsemann Hills and Vestfold Hills. This is ESSO-NCAOR contribution no. 38/2016.

### References

- Asthana R, Shrivastava P K, Beg M J, Swain A K, Dharwadkar A, Roy S K and Srivastava H B (2013) Sedimentary processes in two different polar periglacial environments: Examples from Schirmacher Oasis and Larsemann Hills, East Antarctica *Spl Pub Geol Soc London* **381** 411-427
- Asthana R and Chaturvedi A (1998) The grain-size behavior and morphoscopy of supraglacial sediments, south of Schirmacher Oasis, East Antarctica *Jour Geol Soc India* **52** 557-568
- Bera S K (2004) Late Holocene Palaeo winds and climatic changes in Eastern Antarctica as indicated by long distance transported pollen spores and local microbiota in polar lake core sediments *Curr Sci* **86** 1485-1488
- Blunier T and Brook E J (2001) Timing of millennial-scale climate change in Antarctica and Greenland during the last glacial period *Science* **291** 109-112
- Community Members E P I C A (2006) One-to-one coupling of glacial climate variability in Greenland and Antarctica *Nature* **444** 195-198
- Govil P, Mazumder A, Tiwari A K and Kumar S (2011) Holocene climate variability from the lake sediment core in Larsemann Hills, Antarctica *Jour Geol Soc India* **78** 30-35
- Govil P, Asthana R, Mazumder A and Ravindra R (2012) Grain size distribution and its influence on biological productivity during Holocene in a fresh water lake in Larsemann Hills, Antarctica *Nat Acad Sci Lett* **35** 115-119
- Huang J P, Swain A K, Thacker R W, Ravindra R, Andersen D T and Bej A K (2013) Bacterial diversity of the rock-water interface in an East Antarctic freshwater ecosystem, Lake Tawani(P)<sup>†</sup> Aquat Biosyst **9** 1-10 (http://www. aquaticbiosystems.org/content/9/1/4)
- Huang J P, Hoover R B, Swain A, Murdock C, Andersen D T and Bej A K (2010) Comparison of the microbial diversity and abundance between the freshwater land-locked lakes of Schirmacher Oasis and the perennially ice-covered lake

Untersee in East Antarctica *Proc of SPIE* 7819, 78190W1-W9

- Ingole B S and Parulekar A H (1993) Limnology of Freshwater Lakes at Schirmacher Oasis, East Antarctica *Proc Indian Nat Sci Acad B* **59** 589-600
- Kaplan M and Wolfe A 2006. Spatial and temporal variability of Holocene temperature in the North Atlantic region *Quat Res* 58 223-231
- Lambert F, Bigler M, Steffensen J P, Hutterli M and Fischer H (2012) Centennial mineral dust variability in high-resolution ice core data from Dome C, Antarctica *Clim Past* **8** 609-623
- Mahesh B S, Warrier A K, Mohan R, Tiwari M, Anila B, Aswathi C, Asthana R and Ravindra R (2015) Response of Long Lake sediments to Antarctic climate: A perspective gained from sedimentary organic geochemistry and particle size analysis *Pol Sci* **9** 359-367
- Mathur A K, Asthana R and Ravindra R (2006) Arcellaceans (thecamoebians) from core sediments of Priyadarshini Lake, Schirmacher Oasis, Eastern Antarctica *Curr Sci* **90** 1603-1605
- Mazumder A and Govil P (2013) Signature of warmer Late Holocene around Vestfold Hills, East Antarctica *Canadian Jour Bas Appl Sci* **1** 33-43
- Mazumder A, Govil P, Sharma S, Ravindra R, Khare N and Chaturvedi S K (2013a) A testimony of detachment of an inland lake from marine influence during the mid-Holocene in the Vestfold Hills region, East Antarctica *Limnol Rev* **13** 209-214
- Mazumder A, Govil P, Ravindra R and Khare N (2013b) Indication of colder condition within Holocene period in a freshwater lake in Vestfold Hills area, East Antarctica region *Geosci Jour* **17** 235-239
- Narayana A C, Mohan R and Mishra R (2010) Morphology and surface textures of quartz grains from freshwater lakes of McLeod Island, Larsemann Hills, East Antarctica Curr

Sci 99 1420-1424

- Phartiyal B (2014) Holocene paleoclimatic variation in the Schirmacher Oasis, East Antarctica: A mineral magnetic approach *Pol Sci* **8** 357-369
- Phartiyal B, Sharma A and Bera S K (2011) Glacial lakes and geomorphological evolution of Schirmacher Oasis, East Antarctica, during Late Quaternary *Quat Int* 235 128-136
- Ravindra R (2001) Geomorphology of Schirmacher Oasis, East Antarctica. Proceedings, Symposium on snow, ice and glacier *Geol Surv India Sp Pub* 53 379-390
- Sharma C, Chauhan M S, Bera S K, Sinha R and Upreti D K (2000) Early Holocene sedimentological and palynological studies from Lake Priyadarshini, Eastern Antarctica. In: Vol. of Abstract, 10<sup>th</sup> International Palynological Congress, Nanjing, China, 151-152
- Sharma C, Chauhan M S and Sinha R (2007) Studies on Holocene climatic changes from Priyadarshini Lake sediments, East Antarctica: the palynological evidence *Jour Geol Soc India* 69 92-96
- Sharma C, Bera S K and Upreti D K (2002) Modern pollenspore rain in Schirmacher oasis, East Antarctica *Curr Sci* **82** 88-91
- Shrivastava PK, Asthana R, Roy S K, Swain A K and Dharwadkar A (2012) Provenance and depositional environment of epishelf lake sediment from Schirmacher Oasis, East Antarctica, vis-a-vis scanning electron microscopy of quartz grain, size distribution and chemical parameters Pol Sci 6 165-182
- Singh S M, Ochyra R, Pednekar S M, Asthana R and Ravindra R (2012) A Holocene moss species preserved in lake sediment core and the present moss diversity at Schirmacher Oasis, Antarctica *Ant Sci* **24** 353-358
- Sinha R and Chatterjee A (2000) Lacustrine sedimentology in the Schirmacher Range Area, East Antarctica *Jour Geol Soc India* **56** 39-45
- Sinha R, Sharma C and Chauhan M S (2000a) Sedimentological and pollen studies of Lake Priyadarshini, Eastern Antarctica *Palaeobotanist* **49** 1-8
- Sinha R, Navada S V, Chatterjee A, Kumar S, Mitra A and Nair A R (2000b) Hydrogen and oxygen isotopes analysis of Antarctica Lake waters, Schirmacher Oasis, East Antarctica *Curr Sci* 78 992-995

- Smeltzer E and Swain E B (1985) Answering lake management questions with paleolimnology. Pages 268-274 in Lake Reserves. Management - Practical Applications. Proceedings of 4th Annual Conference and Symposium (NALMS) 390
- Smol J P and Cumming B F (2000) Tracking long-term changes in climate using algal indicators in lake sediments *J Phycol* **36** 986-1011
- Srivastava A K, Ingle P S, Lunge H S and Khare N (2012) Grainsize characteristics of deposits derived from different glacigenic environments of the Schirmacher Oasis, East Antarctica Geologos 18 251-266
- Srivastava A K, Khare N and Ingle P S (2011) Characterization of clay minerals in the sediments of Schirmacher Oasis, East Antarctica: their origin and climatological implications Curr Sci 100 363-372
- Srivastava A K, Randive K R and Khare N (2013) Mineralogical and geochemical studies of glacial sediments from Schirmacher Oasis, East Antarctica *Quat Int* **292** 205-216
- Steig E J, Schneider D P, Rutherford S D, Mann M E, Comiso J C and Shindell D T (2009) Warming of the Antarctic Ice-Sheet surface since the 1957 International Geophysical Year Nature 457 459
- Swadling K M, Dartnall H J G, Gibson J A E, Saulnier-Talbot E and Vincent W F (2001) Fossil Rotifers and the Early Colonization of an Antarctic Lake *Quat Res* **55** 380-384
- Vaughan D G, Marshall G J, Connolley W M, Parkinson C, Mulvaney R, Hodgson D A, King J C, Pudsey C J and Turner J (2003) Recent rapid regional climate warming on the Antarctic Peninsula *Clim Change* **60** 243-274
- Warrier A K, Mahesh B S, Mohan R, Shankar R, Asthana R and Ravindra R (2014) Glacial-interglacial climatic variations at the Schirmacher Oasis, East Antarctica: the first report from environmental magnetism Palaeogeogr Palaeoclimatol Palaeoecol 412 249-260
- Warrier A K, Pednekar H, Mahesh B S, Mohan R and Gazi S (2016) Sediment grain size and surface textural observations of quartz grains in late quaternary lacustrine sediments from Schirmacher Oasis, East Antarctica: Paleoenvironmental significance *Pol Sci* 10 89-100.